Joint European Research Infrastructure network for Coastal Observatories



Delayed Mode Data Management Handbook V1 - D5.1

Grant Agreement n° 262584 Project Acronym: JERICO

Project Title: Towards a Joint European Research Infrastructure

network for Coastal Observatories

Coordination: P. Farcy, IFREMER

jerico@ifremer.fr, www.jerico-fp7.eu

Authors: C Fanara, S Pouliquen, L Petit De La Villeon, G

Maudire and A Crise

<u>Involved Institutions</u>: OGS, IFREMER <u>Version and Date</u>: final, 2012.05.31





Table of Contents

CONCLUSIONS

TABLE O	F CONTENTS	3
1. DOC	UMENT DESCRIPTION	5
2. SUM	MARY AND INTRODUCTION	7
3. MAIN	N REPORT	9
3.1. Co	mmon Standards	9
3.1.1.	Common vocabularies for JERICO delayed-mode and real time data formats and meta-databases	9
3.1.2.	Common data formats	11
3.1.3.	Standard Tools for data access and visualization	14
3.2. JE	RICO Delayed Mode Data Management Procedures	15
3.2.1.	Procedure to provide delayed mode data to JERICO	15
3.2.2.	Description of the Common data formats (including SensorML, Sensor Registry, O&M)	17
3.2.3.	Data quality control for delayed-mode data	17
3.2.4.	Standard Tools for data access and visualization	18

D5.1 - date: 2012.05.31

19



1. Document description





REFERENCES

Annex 1 to the Contract: Description of Work (DoW) version 2011-02-22

Document information				
Document Name	DM Data Management Handbook V1			
Document ID	JERICO-WP5-D5.1-120531-V1			
Revision	Final			
Revision Date	2012.05.31			
Author	C Fanara, S Pouliquen, L Petit De La Villeon, G Maudire and A Crise			
Security				

History						
Revision	Date	Modification	Author			
1.0	2011.12.21	Creation of the document	L Petit De La Villeon, S Pouliquen, G Maudire			
2.0	2012.01.02	Integrations	C Fanara, A Crise			
3.0	2012.03.28	Integrations	C Fanara, A Crise			
4.0	2012.04.02	Integrations	C Fanara, A Crise			
5.0	2012.04.30	Integrations	L Petit De La Villeon, S Pouliquen, G Maudire			
6.0	2012.05.11	Revision	C Fanara, A Crise			

Diffusion list			
Consortium beneficiaries	Х		
Third parties			
Associated Partners			





This document contains information, which is proprietary to the JERICO consortium. Neither this document nor the information contained herein shall be used, duplicated or communicated by any means to any third party, in whole or in parts, except with prior written consent of the JERICO Coordinator.

The information in this document is provided as is and no guarantee or warranty is given that the information is fit for any particular purpose. The user thereof uses the information at its sole risk and liability.

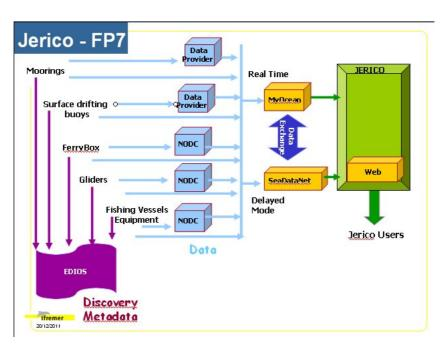
2. Summary and Introduction



The success of the JERICO project mainly depends on the goal of assuring that the flow of real-time and delayed mode data coming from the participating observing networks will be reliable, accessible and easy to distribute.

To get this purpose it is necessary the use of common procedures for real time and delayed mode data management within the JERICO community.

This Handbook aims to be the key tool for harmonizing real time and delayed mode data management for in situ data collection and for providing practical advice to JERICO community in data delivery.



General data flow within JERICO.





The structure of the document derives from current experiences largely (but not exclusively) coming from the major European initiatives for the establishment and coordination of infrastructures for the management and distribution of data and products in Europe (SeaDataNet, MyOCEAN and EuroGOOS Regional Centres).

The first part of the document is dedicated to the description of the common standards (vocabularies, data formats and standard tools) for delayed-mode and real time data.

In the second part the procedures for both type of data are shown.

The Handbook contains all the specific references and links to the basic and most important documents (available on WWW sites) that should help each Data Provider to successfully manage JERICO data from acquisition to dissemination.

The paper, here proposed in his first version, can in future be amended in light of specific needs and extended when required.

3. Main Report

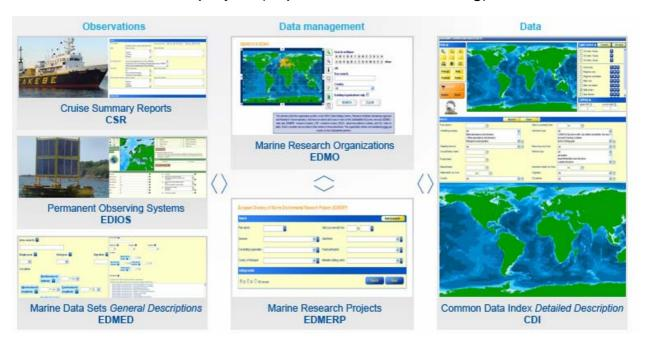




3.1. Common Standards

3.1.1. Common vocabularies for JERICO delayed-mode and real time data formats and meta-databases

The Metadata Management for JERICO will rely on the metadata directories at European level developed in the framework of SeaDataNet EU-FP7 infrastructure project (http://www.seadatanet.org).



These metadata directories at European level will be used to describe:

- Marine Research projects (EDMERP directory) i.e. JERICO and its components, description done by JERICO coordination team;
- Marine Research Organizations (EDMO directory) involved in JERICO project;





- Cruise Summary Reports for cruises which have been conducted for JERICO deployments (if relevant);
- Permanent Observing Systems (EDIOS directory) to describe JERICO platforms.

Populating EDIOS directory with the description of JERICO observing system will be mandatory for fixed stations and ferryboxes.

For gliders it may be possible to populate EDIOS as well.

It will be done using the Mikado tool, an Open Access software developed by SeaDataNet project which is freely downloadable http://www.seadatanet.org/Standards-Software/Software. Mikado user's manual is also available on the same web page. Please, refer to it for further details on managing metadata (information to be typed or extracted from existing meta databases, mandatory and optional fields, ...) and software usage. Helping support may be requested to sdnuserdesk@seadatanet.org. Mikado can be used in two modes:

Manual typing of information when metadata have not been already digitized;

Automatic mode which retrieves, after appropriate configuration, the metadata from any relational database (i.e. supporting SQL language) or Spreadsheet file (e.g. MS/Excel or extracting information from the ROOSes/MyOcean portal platform index).

After generation, metadata must be sent to SeaDataNet according to guidelines provided at the "Metadata: How to contribute?" link (http://www.seadatanet.org/Metadata/How-to-contribute).





3.1.2. Common data formats

JERICO data will be distributed using the EUROGOOS recommended formats endorsed by EuroGOOS institutes at the 2010 annual meeting in Sopot. These recommended formats are either ODV (http://odv.awi.de) or OceanSites NetCDF (http://www.coriolis.eu.org/Data-Services-Products/MyOcean-In-Situ-TAC/Documentation).

Common data formats adopted in JERICO are described in line with data formats adopted within SeaDataNet and MyOcean projects. Data may be provided using alternatively:

- Ocean Data View spread sheet format (ASCII flat file, comma separated values, with a standardized header including parameters and units referring to P011 Common Vocabulary) see http://odv.awi.de;
- NetCDF format using CF convention. OceanSites NetCDF used by MyOcean in-situ TAC developed jointly with EuroGOOS ROOSes (http://www.coriolis.eu.org/Data-Services-Products/MyOcean-In-Situ-TAC/Documentation)
- Optionally, Medatlas format, if already in use at provider's data centre (deprecated).

Description of these common formats may be found at:

http://www.seadatanet.org/Standards-Software/Data-Transport-Formats





Note: The Nemo software tool has been developed by SeaDataNet project to facilitate formatting of data from ASCII files (e.g. instrument vendor formats) to one of the adopted ASCII common formats: Ocean Data View and Medatlas. This software may also optionally extract metadata information from source files in order to facilitate provision of standardized CDI (ISO 19115 metadata).

The Nemo software is freely downloadable from SeaDataNet web site at:

http://www.seadatanet.org/Standards-Software/Software

The NetCDF format is used as an exchange format for Near Real time data distribution especially by the *in-situ* TAC partners and data providers. There is no need of transformation tool. The NetCDF format is planned to be one of the SeaDatanet adopted format.

Important notice:

Since CF convention is restricted to climate change purposes, extensions to this convention may be useful for several type of data (marine chemistry, contaminants and marine biology). These extensions are currently being studied within SeaDataNet project and will be released as soon as possible.

For QC procedures see 3.3 and 4.3.

For the QC flag scale see the following table.



0 N	Meaning No QC was performed Good data Probably good data Bad data that are potentially	- All real-time QC tests passed	Post-recovery mode comment - All post-recovery tests passed.
1 G	Good data Probably good data Bad data that are potentially	All real-time QC tests passed	All post-recovery tests passed.
	Probably good data Bad data that are potentially	tests passed	tests passed.
2 P	Bad data that are potentially	-	
	•		-
to c	correctable These data are not to be used without scientific correction Possible re-calibration needed.	-	-
4 B	Bad data	Data have failed one or more tests.	Data have been examined and they are too bad to be corrected
5 V	Value changed .	Data may be recovered after transmission error	-
6 N	Not used	-	-
7 N	Nominal value	Data were not observed but reported; i.e. an anchor drop position or an instrument target depth, as opposed to a GPS position time series or a pressure sensor time series.	
8 Ir	nterpolated value	Missing data may be interpolated from neighbouring data in space or time	-
9 M	Missing value	-	1





3.1.3. Standard Tools for data access and visualization

The Ocean Data View (ODV) software package is a standard tool for data analysis and visualization. Freely available on the SDN portal

http://www.seadatanet.org/Standards-Software/Software/ODV,

ODV works with oceanographic and other geo-referenced profiles or sequences of data. It is ideal for visual and automatic quality control, since it is plenty of interactive capabilities and supports a wide range of plot types.





3.2. JERICO Delayed Mode Data Management Procedures

3.2.1. Procedure to provide delayed mode data to JERICO

Two possibilities are offered to JERICO data providers to provide delayed mode data to JERICO data management system:

By asking the National Oceanographic Data Centre (NODC) of the provider's country for managing, archiving at long term (during and after the JERICO project) and making access of data acquired during JERICO project.

There is an NODC in all JERICO partners' countries, contact points may be found at http://www.seadatanet.org/Overview/Partners.

➤ By interfacing the provider data system with SeaDataNet. The CDI V2 systems allows connecting the SeaDataNet portal and JERICO data provider databases. It enables that registered users can search for data sets, submit requests for data sets and, if ok, can download data sets from the distributed JERICO data centres via a unique interface at the SeaDataNet portal. In practice, the user downloads data sets directly from the relevant data centres, but the communication is facilitated through the SeaDataNet portal.

Interfacing your own system with SeaDataNet implies the following actions:

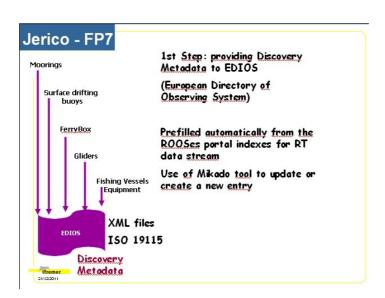
 To control and to format delayed mode data in accordance to SeaDataNet/JERICO adopted common formats (See chapter 2.2);



լովուկոլուկուրդու

- To describe JERICO data using ISO 19115 metadata and to transmit them to SeaDataNet Common Data Index (CDI). Mikado software tool may also be used to generate CDI entries;
- To install SeaDataNet download manager (http://www.seadatanet.org/Standards-Software/Software/Download-Manager) in order to interface data provider's data repository and SeaDataNet web portal (actually the Request Status Manager).

Detailed guidelines may be found in this case at the "<u>Data access: How to contribute?</u>" link (<u>http://www.seadatanet.org/Data-Access/How-to-contribute</u>).







3.2.2. Description of the Common data formats (including SensorML, Sensor Registry, O&M)

(Will be completed in the next version)

3.2.3. Data quality control for delayed-mode data

Data quality procedures to be applied for delayed mode data are described at: http://www.seadatanet.org/Standards-Software/Data-Quality-Control

Data quality procedures are really important for several reasons:

- to detect missing mandatory information and errors made during the transfer or reformatting;
- · to identify duplicates;
- to determine eventually residual spikes and or out-of-scale data, etc;
- to assign a quality flag to each numerical value in order not to modify the observed data points.

The Data Provider can found a guideline (V1) of recommended QC procedures compiled in discussion with IOC, ICES and JCOMM. At present it contains QC methods for CTD (temperature and salinity), current meter data (including ADCP), wave data and sea level data. In a more recent version (V2) QC methods are extended for surface underway data, nutrients, geophysical data, and biological data.





3.2.4. Standard Tools for data access and visualization

The standard tool to access delayed mode data is available from SeaDataNet portal http://www.seadatanet.org/Data-Access

The data access tool is based upon the Common Data Index service, that give users a highly detailed insight in the availability and geographical spreading of marine data across the different National Data Centres across Europe. The CDI provides an ISO19115 based index (meta-database) to individual data sets (such as samples, timeseries, profiles, trajectories, etc) and it provides a unique interface to online data access.

The CDI service has a major functionality: by means of a data shopping, tracking and downloading service mechanism, users are provided with a unique and harmonised access to the data sets, that are managed at the distributed data centres. Furthermore, the data sets are delivered by all data centres in standard SeaDataNet data transport formats (ODV, Medatlas, and NETCDF).

Two interfaces are available, the Common Data Index (CDI) V2 (meta)data access service - Quick Search and the Common Data Index (CDI) V2 (meta)data access service - Extended Search.

Note that a registration in the SeaDataNet User Register is required for submitting data requests and downloading.

4. Conclusions





A first executive draft of the Data Management Handbook has been attained, including the achievements obtained in SeaDataNet and MyOCEAN initiatives and trying to harmonize the distribution process with the existing tool and procedures.

This document will give accurate indications to JERICO data providers but has also to be disseminated and verified on the field, in order to give relevance to possible lacks or imperfections.

The Handbook collects large number of web references and relevant information that will help data managers in dealing with real-time or delayed-mode oceanographic data.

It represents the summing up of the guidelines for the managing and the dissemination of the JERICO data during the Service Access period.

Annexes and References



իսիսիսիսիսիսի

Real Time In Situ data management system for EuroGOOS: A ROOSes-MyOcean joint effort, S Pouliquen and MyOcean INSTAC partners, October 2011, 6th EuroGOOS Conference proceedings

Recommendations for in-situ data Near Real Time Quality Control, S Pouliquen and DATAMEQ Working group, EG10.19, December 2010 (http://www.eurogoos.org/documents/eurogoos/downloads/recommendations-for-rtqc-procedures-v1_2.pdf)

Recommendation for a PAN-European data management system for operational oceanography within EuroGOOS, S Pouliquen and DATAMEQ Working group, DataMEQ-01-2008, V2.1, June 2010 (http://www.eurogoos.org/documents/eurogoos/downloads/recommendations s_for_a_pan_eu_data_sysem_from_datameq-wg_v2.1.pdf)

SeaDataNet delivrable 5.7 "User manual and instructions for compiling the CDI metadata, coupling table and associated data" http://www.seadatanet.org/Data-Access/How-to-contribute

SeaDataNet delivrable 4.6 "User manual and instructions for updating EDMED, EDMERP, EDIOS, EDMO and CSR" http://www.seadatanet.org/Metadata/How-to-contribute